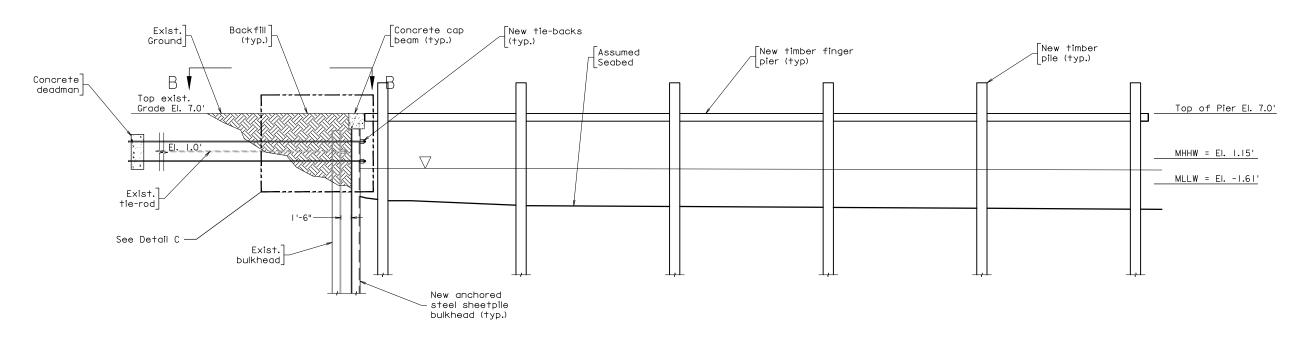


 STATE
 FEDERAL AID
 STATE
 SHEE

 ROUTE
 PROJECT
 ROUTE
 PROJECT
 NO.

 VA.
 NHPP-5A03(992)
 64
 0064-M06-033-501,XXX

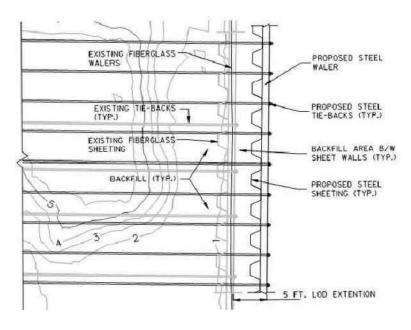


SECTION

JPA(17)

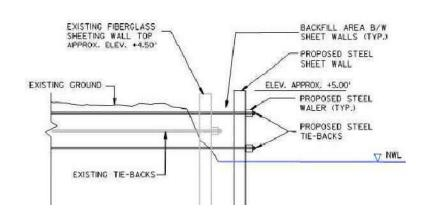
WILLOUGHBY DOCK SECTION

Scale: I = 75



DETAIL B

Dock support anchorage
Not to scale



DETAIL C

Dock support detail

Not to scale

PRELIMINARY PLANS
THESE PLANS NOT TO BE USED
FOR CONSTRUCTION OR THE
ACQUISITION OF RIGHT OF WAY

MOTT MACDONALD ARLINGTON, VA STRUCTURAL ENGINEER

Scale: As Shown

FINAL PLAN REVISIONS SUBMITTAL DATE:

NO. DATE AUTH. DESCRIPTION NO. DATE AUTH. DESCRIPTION

I 12/19/2019 DG GENERAL UPDATE



	HAMPTON ROADS
7	CONNECTOR PARTNERS

	прр	МОТ	T DONALD	D
64	חטא	MAC	DONALD	D
9	Design	Joint	Venture	С

esigned: CL	
awn:NW	DATE: August 15, 2019
necked: KFG	

WILLOUGHBY SPIT SITE LAYDOWN
DOCK SECTION

Plan No.	Sheet No.
	JPA(18)

ATTACHMENT G-3C: ROADWAY SECTIONS

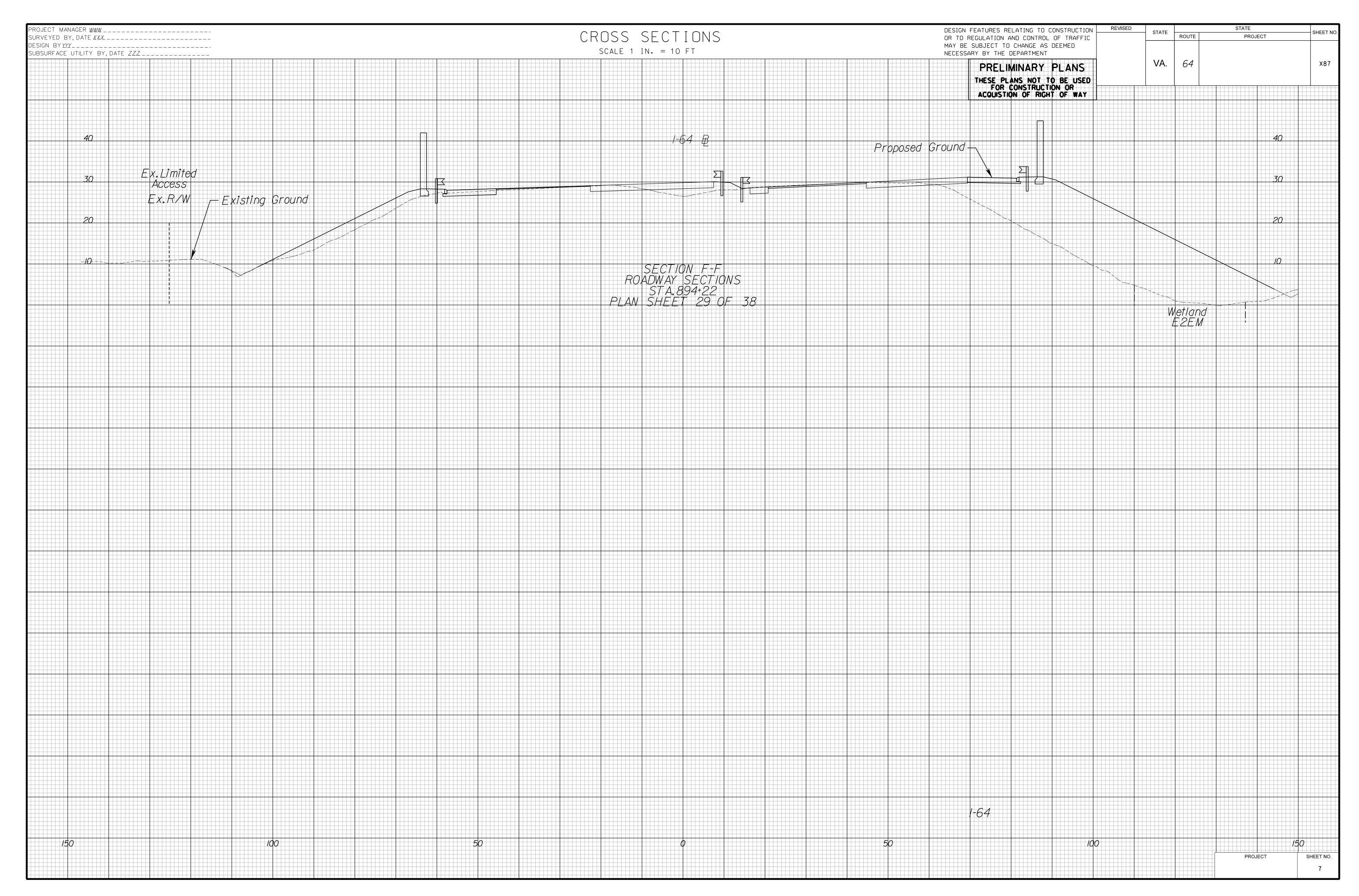
PROJECT MANAGER WWWSURVEYED BY, DATE XXX DESIGN BY YYYSUBSURFACE UTILITY BY, DATE ZZZ	CROSS SECTIONS SCALE 1 IN. = 10 FT	DESIGN FEATURES RELATING TO CONSTRUCTION RED OR TO REGULATION AND CONTROL OF TRAFFIC MAY BE SUBJECT TO CHANGE AS DEEMED NECESSARY BY THE DEPARTMENT	STATE ROUTE	STATE SHEET
		PRELIMINARY PLANS THESE PLANS NOT TO BE USED FOR CONSTRUCTION OR ACQUISTION OF RIGHT OF WAY	VA. 64	XI
Proposed Ground—				
		r—Existing Ground		.30
Ex.R/W	1-64 B	/ Ex.Limited Access / Ex.R/W		20
Existing Cemetary—		R_SNSE \$\frac{1}{5}\frac{1}{1}\frac{1}\frac{1}{1}\frac{1}{1}\frac{1}{1}\frac{1}{1}\frac{1}\frac{1}{1}\frac{1}\frac{1}{1}\frac{1}\frac{1}\frac{1}{1}\frac{1}\frac{1}{1		10
	SECTION A-A ROADWAY SECTIONS STA.518+25 PLAN SHEET 2 OF 38			
150		1-64		150
				PROJECT SHEET NO

PROJECT MANAGER <u>Www</u> SURVEYED BY, DATE XXX	CROSS SECTIONS	DESIGN FEATURES RELATING TO CONSTRUCTION OR TO REGULATION AND CONTROL OF TRAFFIC		SHEET NO
DESIGN BY <i>YYY</i> Subsurface utility by, date <i>ZZZ</i>	SCALE 1 IN. = 10 FT	MAY BE SUBJECT TO CHANGE AS DEEMED NECESSARY BY THE DEPARTMENT		
		PRELIMINARY PLANS	VA. 64	X13
		THESE PLANS NOT TO BE USED FOR CONSTRUCTION OR ACQUISTION OF RIGHT OF WAY		
		ACQUISTION OF RIGHT OF WAY		
		Evictio	g Ground—	
			<i>J. G. I. Od I I I</i>	
	1-64 B		20	
Proposed Ground—				
10			10	
	SECTION B-B ROADWAY SECTIONS STA.537+44 PLAN SHEET 3 OF 38			
Wetland !!!! E2EM Wetland	STA. 537+44			
E2EM Wetland E2SS	PLAN SHEET 3 OF 38			
		1-64		
		1-64		
		1-64		
150	50 0 50	1-64	O 1/50	SHEET NO

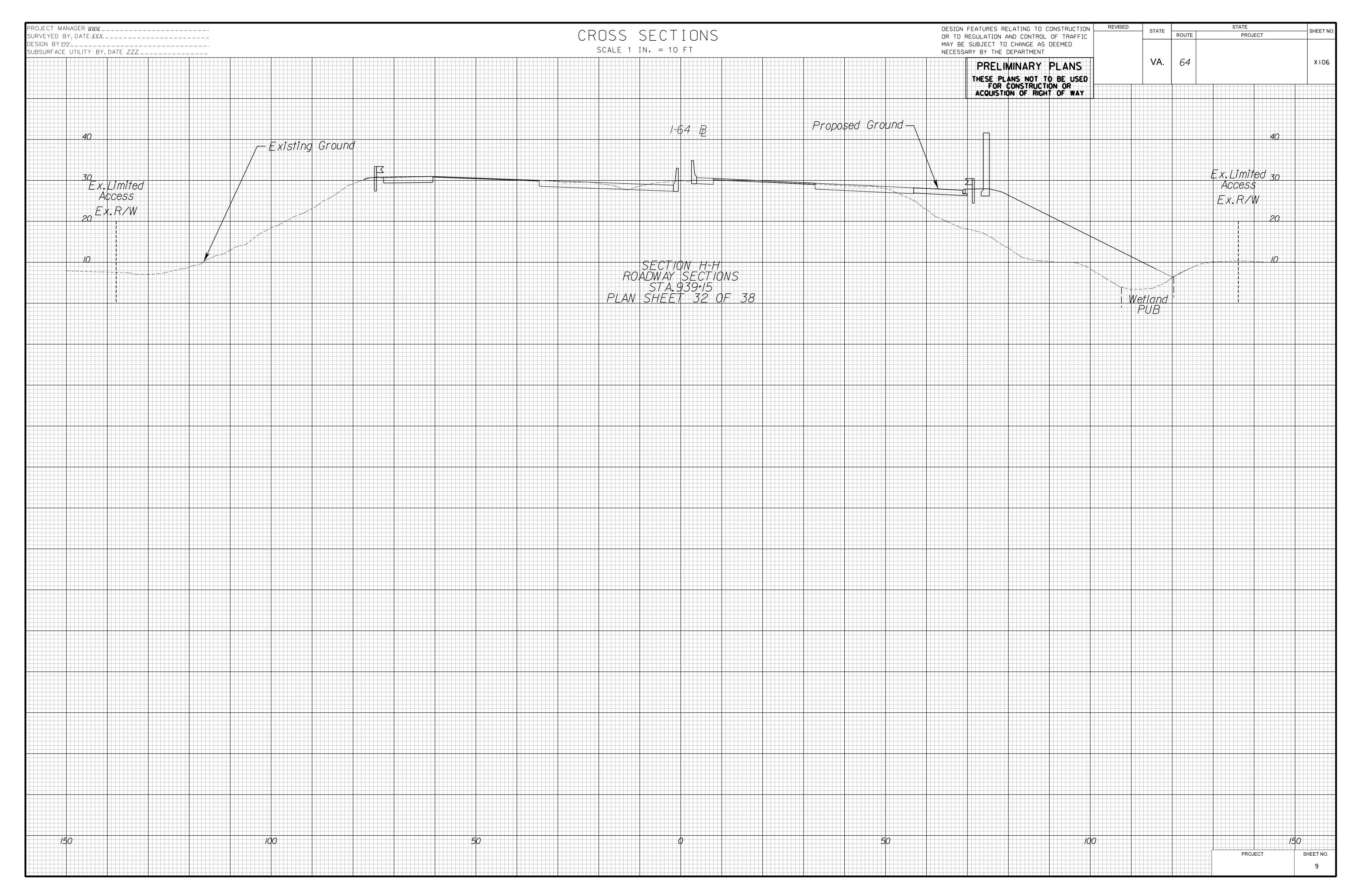
PROJECT MANAGER WWW		O D O O O O O D O D O D O D O D O D O D	SIGN FEATURES RELATING TO CONSTRUCTION	REVISED STATE STATE	OUEET W
SURVEYED BY, DATE XXX		CRUSS SECTIONS	TO REGULATION AND CONTROL OF TRAFFIC		OJECT SHEET NO
DESIGN BY YYYSUBSURFACE UTILITY BY, DATE ZZZ		MAY	Y BE SUBJECT TO CHANGE AS DEEMED CESSARY BY THE DEPARTMENT		
			PRELIMINARY PLANS	VA.	X210
			THESE PLANS NOT TO BE USED		
			THESE PLANS NOT TO BE USED FOR CONSTRUCTION OR ACQUISTION OF RIGHT OF WAY		
			ACQUISTION OF RIGHT OF WAT		
		Propos	sed Ground—		
		BRAMP MENS			
		Proposed Ground			
	Existing Ground				
				WBL	
10					
	+				
	Wetland				
	E2EM Wet/a.				
		THE SECTION C+C++++++++++++++++++++++++++++++++++			
		SECTION C-C ROADWAY SECTIONS RAMP MENS PLAN SHEET 3 OF 38			
		I RAMP MENS L			
		HILLIAM SHEEM 3 OF 38			
		50 50			
					140
					/JU
				PRO	OJECT SHEET NO.
					3

PROJECT MANAGER WWWSURVEYED BY, DATE XXX	CROSS SECTIONS	DESIGN FEATURES RELATING TO CONSTRUCTION REVISED STATE OR TO REGULATION AND CONTROL OF TRAFFIC ROUTE PROJECT	SHEET NO
DESIGN BY YYYSUBSURFACE UTILITY BY, DATE ZZZ		MAY BE SUBJECT TO CHANGE AS DEEMED NECESSARY BY THE DEPARTMENT	
		PRELIMINARY PLANS	X171
		THESE PLANS NOT TO BE USED FOR CONSTRUCTION OR ACQUISTION OF RIGHT OF WAY	
		ACQUISTION OF RIGHT OF WAY	
	Proposed MSF		
	Proposed MSE Retaining Wall Droposed Cround		
	/ Neronning Won ——Proposed Ground		
	Prop Limited		
20	Prop. Limited Access	Existing Ground 20	
		10	
	Wetland Wetland		
	Hertland PSS PSS PSS PSS PSS PSS PSS PSS PSS PS		
	SECTION D-D ROADWAY SECTIONS RAMP BV PLAN SHEET 21 OF 38		
	RAMP BV		
	PLAM SHEET 21 OF 38		
150 100 50		100	0
		PROJECT	SHEET NO.
			ວ

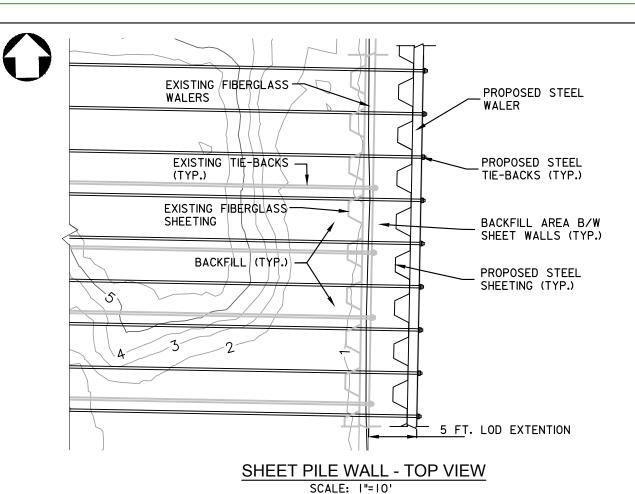
PROJECT MANAGER WWW Surveyed by, date XXX Design by YYY		CROSS SECTIONS SCALE 1 IN. = 10 FT	DESIGN FEATURES RELATING TO CONSTRUCTION REVISED OR TO REGULATION AND CONTROL OF TRAFFIC MAY BE SUBJECT TO CHANGE AS DEEMED	STATE STATE SHEET N
SUBSURFACE UTILITY BY, DATE ZZZ		SCALE I IIV. — IU FI	NECESSARY BY THE DEPARTMENT PRELIMINARY PLANS THESE BLANS NOT TO BE USED	VA. x181
			THESE PLANS NOT TO BE USED FOR CONSTRUCTION OR ACQUISTION OF RIGHT OF WAY	
	Noise Barrier Wall —	Proposed	' Ground—	
.30	Existing Ground —	Proposed Ground		WBL 30
				30
	Ex. Limited Access			
20	Ex. P/W	RAMP ANSW B		20
	Wetland			
	Wetland The state of the stat	SECTION E-E ROADWAY SECTIONS RAMP 4NSW PLAN SHEET 26 OF 38		
		PLAN SHEET 26 OF 38		
150		0 50		150
				PROJECT SHEET NO.
				6



PROJECT MANAGER WWWSURVEYED BY, DATE XXX	CROSS SECTIONS	DESIGN FEATURES RELATING TO CONSTRUCTION REVISE OR TO REGULATION AND CONTROL OF TRAFFIC	STATE STATE SHEET NO
DESIGN BY YYYSUBSURFACE UTILITY BY, DATE ZZZ	SCALE 1 IN. = 10 FT	MAY BE SUBJECT TO CHANGE AS DEEMED NECESSARY BY THE DEPARTMENT	
		PRELIMINARY PLANS	VA. x188
		THESE PLANS NOT TO BE USED FOR CONSTRUCTION OR ACQUISTION OF RIGHT OF WAY	
		1 ACGUISTION OF RIGHT OF WAT	
		Proposed Culvert Extension	
		r Existing Ground	
		/ Approx. Mean High Water = 0.95' NAVD88	
20	Proposed Ground—	Ex. Limited Access	20
	RAMP BA B	Ex. R/W	
			10
	The stand of the s	S CREEK! Wetland! E2EM	
	SECTION G-G ROADWAY SECTIONS RAMP BA PLAN SHEET 30 OF 38		
	RAMP BA		
	PLAN SHEET 30 OF 38		
/50	50	50 1/00	150

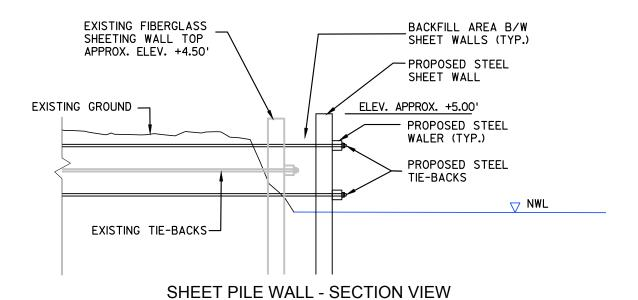








VICINITY MAP



SCALE: H I"=10' V I"=5'

Rev No. Date Design Review Checked Description

O 11/08/19 JF JI AP FIRST ISSUE

HAMPTON ROADS

HAMPTON ROADS

HAMPTON ROADS

FIRST SEGMENT 3
WILLOUGHBY SPIT YARD
SITE OFFICES—SHEET PILE WALL
CONCEPT DRAWINGS

Title:

SEGMENT 3
WILLOUGHBY SPIT YARD
SITE OFFICES—SHEET PILE WALL
CONCEPT DRAWINGS

1/10

T - 00GENE-INS-DWG-HRCP-100032-00 1/1



ATTACHMENT G-4A: PJD SEPTEMBER 2017



DEPARTMENT OF THE ARMY

US ARMY CORPS OF ENGINEERS
NORFOLK DISTRICT
FORT NORFOLK
803 FRONT STREET
NORFOLK VA 23510-1011

September 19, 2017

PRELIMINARY JURISDICTIONAL DETERMINATION

Eastern Virginia Regulatory Section NAO-1994-01166 (Hampton Roads/ Chesapeake Bay)

Scott Smizik, Location Studies Project Manager VDOT, Environmental Division 1401 East Broad Street Richmond. Virginia 23219

Dear Mr. Smizik:

This letter is in regard to your request for a preliminary jurisdictional determination for waters of the U.S. (including wetlands) on property known as the Hampton Roads Crossing, located in areas within and adjacent to Virginia Department of Transportation (VDOT) right-of-way that extends from the Route 664 interchange in Hampton to Route 564 in Norfolk, Virginia (see attached location map).

The maps entitled "Hampton Roads Crossing Study - Wetland Delineation Maps" (maps 1-20) by RK&K dated July 2017 and Corps date stamped as received on June 30, 2017 (on file at the Corps) provides the location(s) of waters and wetlands on the property listed above. The basis for this delineation includes application of the Corps' 1987 Wetland Delineation Manual (and Regional Supplement to the Corps of Engineers Wetland Delineation Manual: Atlantic and Gulf Coastal Plain Region) and the positive indicators of wetland hydrology, hydric soils, and hydrophytic vegetation and the presence of an ordinary high water mark. The following aquatic resources were confirmed within the study area (all acreages are approximate): 279.24 acres of estuarine open water: 15.97 acres of estuarine emergent wetlands: 0.17 acres of estuarine forested wetlands; 0.11 acres of estuarine intertidal reef; 0.73 acres of estuarine intertidal scrub-shrub wetlands; 8.96 acres of estuarine intertidal unconsolidated shore; 1.76 acres of mudflat, 1.03 acres of jurisdictional ditch; 8.01 acres of palustrine emergent wetlands; 3.01 acres of palustrine forested wetlands; 3.24 acres of palustrine unconsolidated bottom; 2.98 acres of palustrine scrub-shrub wetlands, and 544 linear feet of stream.

Discharges of dredged or fill material, including those associated with mechanized landclearing, into waters and/or wetlands on this site may require a Department of the Army permit and authorization by state and local authorities including a Virginia Water Protection Permit from the Virginia Department of Environmental Quality (DEQ), a permit from the Virginia Marine Resources Commission (VMRC) and/or a permit from your local wetlands board. This letter is a confirmation of the Corps preliminary jurisdiction for the waters and/or wetlands on the subject property and does not

authorize any work in these areas. Please obtain all required permits before starting work in the delineated waters/wet/and areas.

This is a preliminary jurisdictional determination and is therefore not a legally binding determination regarding whether Corps jurisdiction applies to the waters or wetlands in question. Accordingly, you may either consent to jurisdiction as set out in this preliminary jurisdictional determination and the attachments hereto if you agree with the determination, or you may request and obtain an approved jurisdictional determination.

Please note that there are at least two tidal wetland areas within the project study area that may have been constructed or restored to compensate for previous wetland impacts. One of these is located in the Mallory Street interchange in Hampton, and the other is commonly referred to as the "Monkey Bottom" mitigation site on U.S. Navy property on map 14 of 20. Impacts to these areas may have to be compensated for at higher ratios. At this time, there are very few commercial wetland credits available in the Hydrologic Units in which this project is located.

Enclosed is a copy of the "Preliminary Jurisdictional Determination Form". Please review the document, sign, and return one copy to me by email (george.a.janek@usace.army.mil) or by standard email to Ms. Katy Damico, of my staff, either via email (katy.r.damico@usace.army.mil) or via standard mail to US Army Corps of Engineers, Regulatory Branch, ATTN: George Janek, 803 Front Street Norfolk, Virginia 23510 within 30 days of receipt and keep one for your records. This delineation of waters and/or wetlands is valid for a period of five years from the date of this letter unless new information warrants revision prior to the expiration date.

If you have any questions, please contact me by telephone at 757-201-7135 or by email at qeorge.a.janek@usace.army.mil

Sincerely,

George Janek

Project Manager, Eastern Virginia

Regulatory Section

Enclosure(s):
Appeals Form
Delineation Map
Preliminary Jurisdictional Determination Form

Cc: Travis Comer, RK&K

Larissa Ambrose, Virginia Department of Environmental Quality

Randy Owen, VMRC

PRELIMINARY JURISDICTIONAL DETERMINATION FORM

BACKGROUND INFORMATION:

A. REPORT COMPLETION DATE FOR PRELIMINARY JURISDICTIONAL DETERMINATION (JD): Tucsday, September 19, 2017

B. NAME AND ADDRESS OF PERSON REQUESTING PRELIMINARY JD:

Scott Smizik, Location Studies Project Manager VDOT, Environmental Division 1401 East Broad Street Richmond, VA 23219

C. DISTRICT OFFICE: Norfolk District (CENAO-REG)

FILE NAME: Hampton Roads Crossing JD

FILE NUMBER: NAO-1994-01166

D. PROJECT LOCATION(S) AND BACKGROUND INFORMATION:

(USE THE ATTACHED TABLE TO DOCUMENT MULTIPLE WATERBODIES AT DIFFERENT SITES)

State: VIRGINIA County/parish/borough: City: Hampton and Norfolk

Center coordinates of site (lat/long in degree decimal format):

Latitude: 36.9843 ° N Longitude: -76.3031 ° W

Universal Transverse Mercator:

Name of nearest waterbody: Hampton Roads/ Chesapeake Bay

Identify (estimate) amount of waters in the review area:

Non-wetland waters: linear feet: width (ft); and/or 300 acres.

Cowardin Class: Estuarine open water (Chesapeake Bay waters along exist. tunnel)

Stream Flow: variable

Wetlands: 30.87 acres

Cowardin Class: combination of E2EM, E2FO, E2SS, PEM, PFO, PSS

Name of any water bodies on the site that have been identified as Section 10 waters:

Tidal: Hampton Roads, Chesapeake Bay, and all tidal tributaries

Non-Tidal: N/A

E. REVIEW PERFORMED FOR SITE EVALUATION (CHECK ALL THAT APPLY):

Office (Desk) Determination. Date: September 19, 2017

Field Determination. Date(s): May 10-11, 17-18, 2017

- 1. The Corps of Engineers believes that there may be jurisdictional waters of the United States on the subject site, and the permit applicant or other affected party who requested this preliminary JD is hereby advised of his or her option to request and obtain an approved jurisdictional determination (JD) for that site. Nevertheless, the permit applicant or other person who requested this preliminary JD has declined to exercise the option to obtain an approved JD in this instance and at this time.
- 2. In any circumstance where a permit applicant obtains an individual permit, or a Nationwide General Permit (NWP) or other general permit verification requiring "pre-construction notification" (PCN), or requests verification for a non-reporting NWP or other general permit, and the permit applicant has not requested an approved JD for the activity, the permit applicant is hereby made aware of the following: (1) the permit applicant has elected to seek a permit authorization based on a preliminary JD, which does not make an official determination of jurisdictional waters; (2) that the applicant has the option to request an approved JD before accepting the terms and conditions of the permit authorization, and that basing a permit authorization on an approved JD could possibly result in less compensatory mitigation being required or different special conditions; (3) that the applicant has the right to request an individual permit rather than accepting the terms and conditions of the NWP or other general permit authorization; (4) that the applicant can accept a permit authorization and thereby agree to comply with all the terms and conditions of that permit, including whatever mitigation requirements the Corps has determined to be necessary; (5) that undertaking any activity in reliance upon the subject permit authorization without requesting an approved JD constitutes the applicant's acceptance of the use of the preliminary JD, but that either form of JD will be processed as soon as is practicable; (6) accepting a permit authorization (e.g., signing a proffered individual permit) or undertaking any activity in reliance on any form of Corps permit authorization based on a preliminary JD constitutes agreement that all wetlands and other water bodies on the site affected in any way by that activity are jurisdictional waters of the United States, and precludes any challenge to such jurisdiction in any administrative or judicial compliance or enforcement action, or in any administrative appeal or in any Federal court; and (7) whether the applicant elects to use either an approved JD or a preliminary JD, that JD will be processed as soon as is practicable. Further, an approved JD, a proffered individual permit (and all terms and conditions contained therein), or individual permit denial can be administratively appealed pursuant to 33 C.F.R. Part 331, and that in any administrative appeal, jurisdictional issues can be raised (see 33 C.F.R. 331.5(a)(2)). If, during that administrative appeal, it becomes necessary to make an official determination whether CWA jurisdiction exists over a site, or to provide an official defineation of jurisdictional waters on the site, the Corps will provide an approved JD to accomplish that result, as soon as is practicable.
- 3. This preliminary JD finds that there "may be" waters of the United States on the subject project site, and identifies all aquatic features on the site that could be affected by the proposed activity, based on the following information:

SUPPORTING DATA:

Data reviewed for preliminary JD (check all that apply) - checked items should be included in case file and, where checked and requested, appropriately reference sources below.

Maps, plans, plots or plat submitted by or on behalf of the applicant/consultant:

Wetland defineation maps, sheets 1-20, received by the Corps on June 30, 2017, Soils Maps, Topographic Maps, 100-year Floodplains
Maps, all included in the "Wetlands and Waters Technical Memorandum".

on behalf of the applicant/consultant
ineation report.
eets/delineation report.
as:
UC maps in CorpsMap
cale & quad name: 24K; Hampton and Norfolk North quad
n Service Soil Survey.
ite name:
(National Geodetic Vertical Datum of 1929)
) :
): ground photos included in "Wetlands and Waters Tech Memo"
ponse letter:
led on this form has not necessarily been
ied upon for later jurisdictional
10 1
14-11
la las
Signature of person requesting Preliminary JD
(REQUIRED, unless obtaining the signature is impracticable)
9/29/17
Date

NOTIFICATION OF ADMINISTRATIVE APPEAL OPTIONS AND PROCESS AND REQUEST FOR APPEAL

Λppli	icant: VDOT c/o Scott Smizik	File Number: NAO-1994-01166	Date: Sept. 19, 2017
Attac	hed is:		See Section below
	INITIAL PROFFERED PERMIT (Standard Permit or Letter of permission)		A
	PROFFERED PERMIT (Standard Permit or Letter of permission)		В
	PERMIT DENIAL		С
	APPROVED JURISDICTIONAL DET	ERMINATION	D
XX	PRELIMINARY JURISDICTIONAL D	DETERMINATION	Е

SECTION I - The following identifies your rights and options regarding an administrative appeal of the above decision. Additional information may be found at

http://www.usace.army.mil/Missions/CivilWorks/RegulatoryProgramandPermits/appeals.aspx or Corps regulations at 33 CFR Part 331.

- A: INITIAL PROFFERED PERMIT: You may accept or object to the permit.
- ACCEPT: If you received a Standard Permit, you may sign the permit document and return it to the district engineer for final
 authorization. If you received a Letter of Permission (LOP), you may accept the LOP and your work is authorized. Your
 signature on the Standard Permit or acceptance of the LOP means that you accept the permit in its entirety, and waive all rights
 to appeal the permit, including its terms and conditions, and approved jurisdictional determinations associated with the permit.
- OBJECT: If you object to the permit (Standard or LOP) because of certain terms and conditions therein, you may request that the permit be modified accordingly. You must complete Section II of this form and return the form to the district engineer. Your objections must be received by the district engineer within 60 days of the date of this notice, or you will forfeit your right to appeal the permit in the future. Upon receipt of your letter, the district engineer will evaluate your objections and may: (a) modify the permit to address all of your concerns, (b) modify the permit to address some of your objections, or (c) not modify the permit having determined that the permit should be issued as previously written. After evaluating your objections, the district engineer will send you a proffered permit for your reconsideration, as indicated in Section B below.
- B: PROFFERED PERMIT: You may accept or appeal the permit
- ACCEPT: If you received a Standard Permit, you may sign the permit document and return it to the district engineer for final authorization. If you received a Letter of Permission (LOP), you may accept the LOP and your work is authorized. Your signature on the Standard Permit or acceptance of the LOP means that you accept the permit in its entirety, and waive all rights to appeal the permit, including its terms and conditions, and approved jurisdictional determinations associated with the permit.
- APPEAL: If you choose to decline the proffered permit (Standard or LOP) because of certain terms and conditions therein, you
 may appeal the declined permit under the Corps of Engineers Administrative Appeal Process by completing Section 11 of this
 form and sending the form to the division engineer. This form must be received by the division engineer within 60 days of the
 date of this notice.
- C: PERMIT DENIAL: You may appeal the denial of a permit under the Corps of Engineers Administrative Appeal Process by completing Section II of this form and sending the form to the division engineer. This form must be received by the division engineer within 60 days of the date of this notice.
- D: APPROVED JURISDICTIONAL DETERMINATION: You may accept or appeal the approved JD or provide new information.
- ACCEPT: You do not need to notify the Corps to accept an approved JD. Failure to notify the Corps within 60 days of the date of this notice, means that you accept the approved JD in its entirety, and waive all rights to appeal the approved JD.
- APPEAL: If you disagree with the approved JD, you may appeal the approved JD under the Corps of Engineers Administrative Appeal Process by completing Section II of this form and sending the form to the division engineer. This form must be received by the division engineer within 60 days of the date of this notice.

regarding the preliminary JD. The Preliminary JD is	IRISDICTIONAL DETERMINATION: You do not need to respond to the Corps ary JD. The Preliminary JD is not appealable. If you wish, you may request an ay be appealed), by contacting the Corps district for further instruction. Also you may	
provide new information for further consideration by		
SECTION II - REQUEST FOR APPEAL or OBJECT	IONS TO AN INITIAL PRO	OFFERED PERMIT
REASONS FOR APPEAL OR OBJECTIONS: (Description of the profession o	be your reasons for appealing the	decision or your objections to an
ADDITIONAL INFORMATION: The appeal is limited to a revier record of the appeal conference or meeting, and any supplemental clarify the administrative record. Neither the appellant nor the Coyou may provide additional information to clarify the location of its conference of the administrative record.	information that the review office rps may add new information or a nformation that is already in the a	er has determined is needed to nalyses to the record. However,
POINT OF CONTACT FOR QUESTIONS OR INFOR		
If you have questions regarding this decision and/or the appeal process you may contact: George Janek U.S. Army Corps of Engineers, WR-RE 803 Front Street, Norfolk, VA 23510-1011	If you only have questions regarding the appeal process you may also contact: Mr. James W. Haggerty Regulatory Program Manager (CENAD-PD-OR) U.S. Army Corps of Engineers	
Telephone: 757-201-7135	Fort Hamilton Military Community 301 General Lee Avenue Brooklyn, New York 11252-6700 Telephone number: 347-370-4650	
RIGHT OF ENTRY: Your signature below grants the right of entry to Corps of Engineers personnel, and any government consultants, to conduct investigations of the project site during the course of the appeal process. You will be provided a 15 day notice of any site investigation, and will have the opportunity to participate in all site investigations.		
	Date:	Telephone number:
Signature of appellant or agent.		



DEPARTMENT OF THE ARMY

US ARMY CORPS OF ENGINEERS NORFOLK DISTRICT FORT NORFOLK 803 FRONT STREET NORFOLK VA 23510-1011

September 19, 2017

Supplemental Preapplication Information

Project Number: NAO-1994-01166 Applicant: VDOT Project Location: Hampton Roads Crossing, Interstate 64 in Hampton and Norfolk
1. A search of the Virginia Department of Historic Resources data revealed the following:
☐ No known historic properties are located on the property.
☐ The following known architectural resources are located on the property:
☐ The following known archaeological resources are located on the property:
The following known historic resources are located in the vicinity of the property (potential effects to these resources from future development): 44HT0055, 44HT0037, 44HT0036, 44HT0027 (Fort Monroe), 44HT0101 (Fort Wool), 44NR0015 (USS Stringham) This is not an exhaustive list as there are too many architectural resources to list.
 The information above is for planning purposes only. In most cases, the property has not been surveyed for historic resources. Undiscovered historic resources may be located on the subject property or adjacent properties and this supplemental information is not intended to satisfy the Corps' requirements under Section 106 of the National Historic Preservation Act (NHPA). Prospective permittees should be aware that Section 110k of the NHPA (16 U.S.C. 470h-2(k)) prevents the Corps from granting a permit or other assistance to an applicant who, with intent to avoid the requirements of Section 106 of the NHPA, has intentionally significantly adversely affected a historic property to which the permit would relate, or having legal power to prevent it, allowed such significant adverse effect to occur, unless the Corps, after consultation with the Advisory Council on Historic Preservation (ACHP), determines that circumstances justify granting such assistance despite the
 A search of the data supplied by the U.S. Fish & Wildlife Service, the Virginia Department of Conservation and Recreation and the Virginia Department of Game and Inland Fisheries revealed the following:
No known populations of threatened or endangered species are located on or within the vicinity of the subject property.
The following federally-listed species may occur within the vicinity of the subject property: Atlantic sturgeon, loggerhead sea turtle.

for

Please note this information is being provided to you based on the preliminary data you submitted to the Corps relative to project boundaries and project plans. Consequently, these findings and recommendations are subject to change if the project scope changes or new information becomes available and the accuracy of the data.

☐ The following state-listed (or other) species may occur within the vicinity of the subject

property: Gull-billed tern (Sterna nilotica).

Hampton Roads Crossing Study Wetland Delineation Maps

Index Sheet
July 2017

Legend

____Ma

Map Pages



Study Area

5,000

10,000

15,000

1 inch = 5,000 feet









Hampton Roads Crossing Study -Wetland Delineation Maps

Index Sheet
July 2017


Legend

Map Pages

Study Area

0 5,000 10,000 15,000

1 inch = 5,000 feet



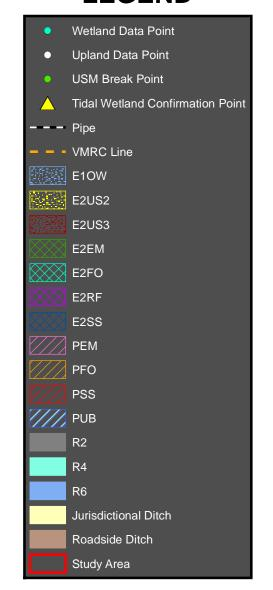


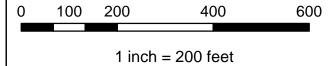




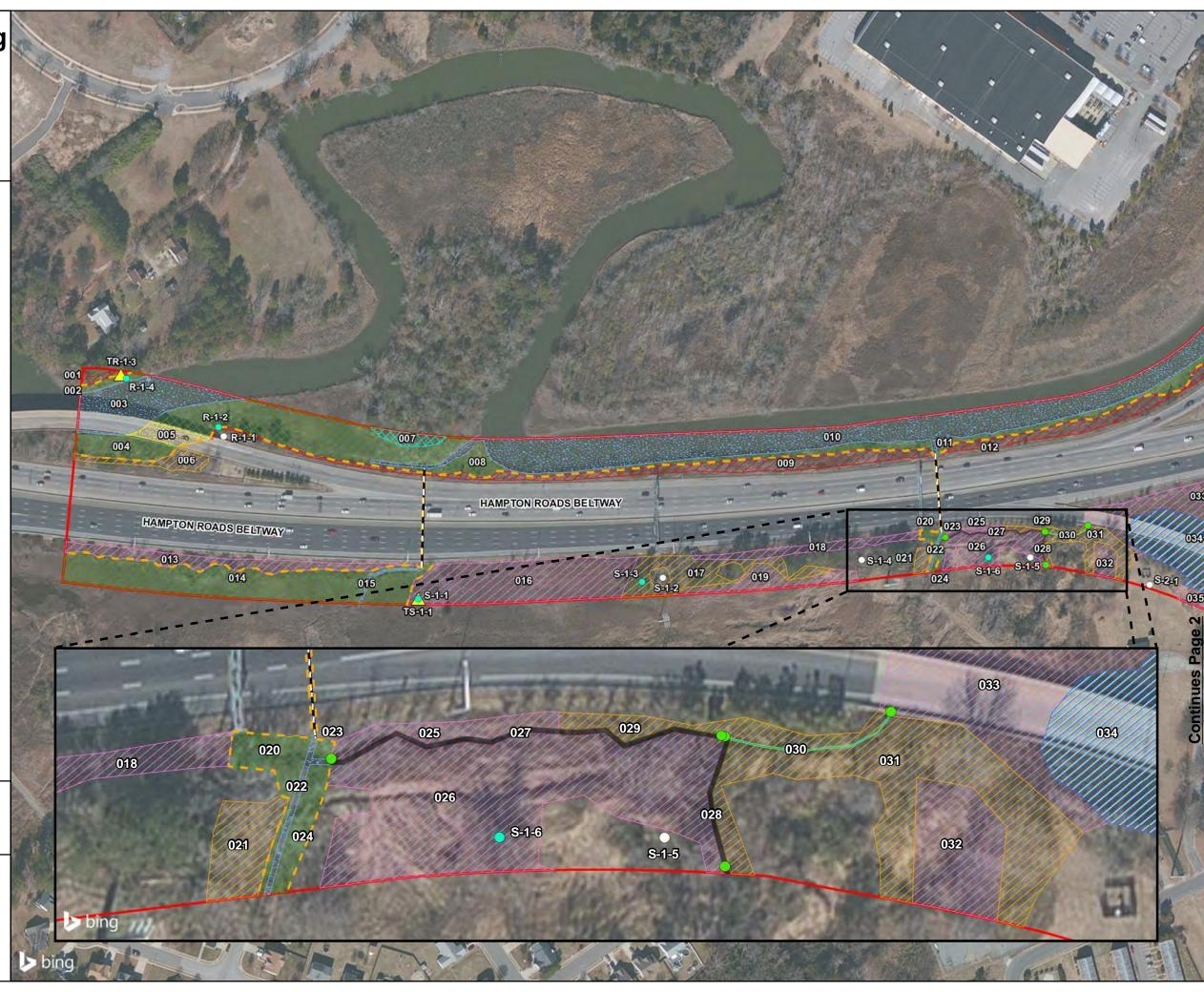
Hampton Roads Crossing Study - Wetland Delineation Maps Map 1 of 20 July 2017

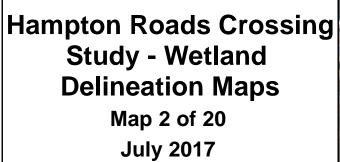
LEGEND



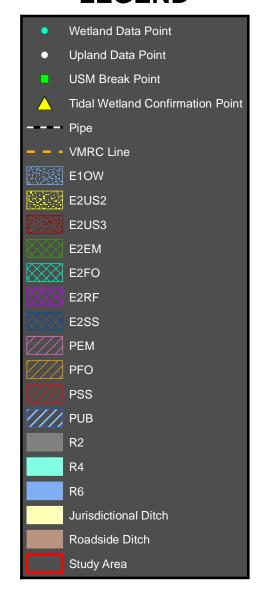


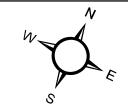






LEGEND










Hampton Roads Crossing Study - Wetland Delineation Maps Map 3 of 20 July 2017

LEGEND



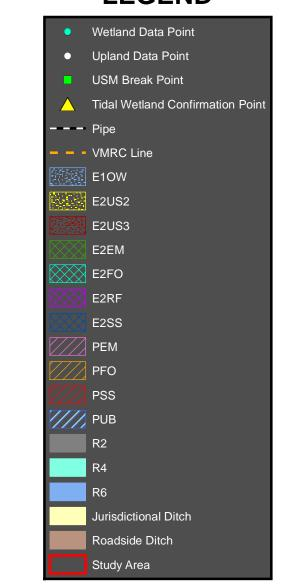


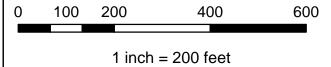


Hampton Roads Crossing Study - Wetland Delineation Maps Map 4 of 20

LEGEND

July 2017





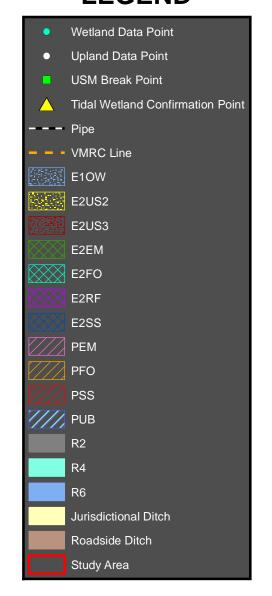


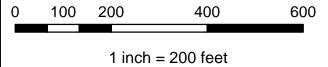


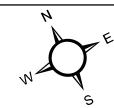


Hampton Roads Crossing Study - Wetland Delineation Maps Map 5 of 20 July 2017

LEGEND





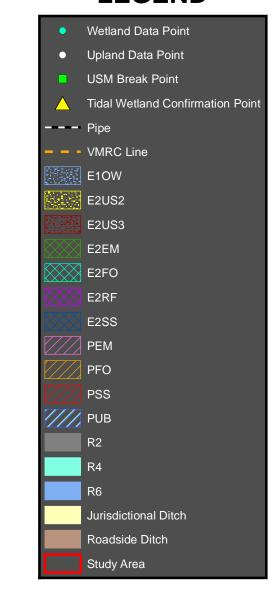






Hampton Roads Crossing Study - Wetland Delineation Maps Map 6 of 20 July 2017

LEGEND



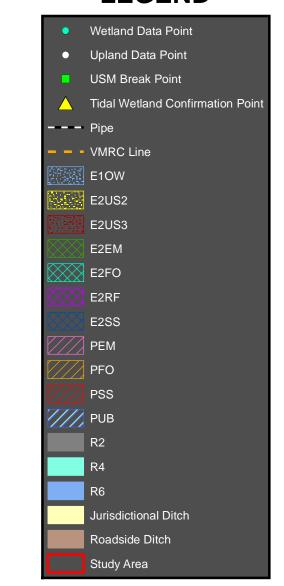


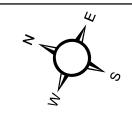




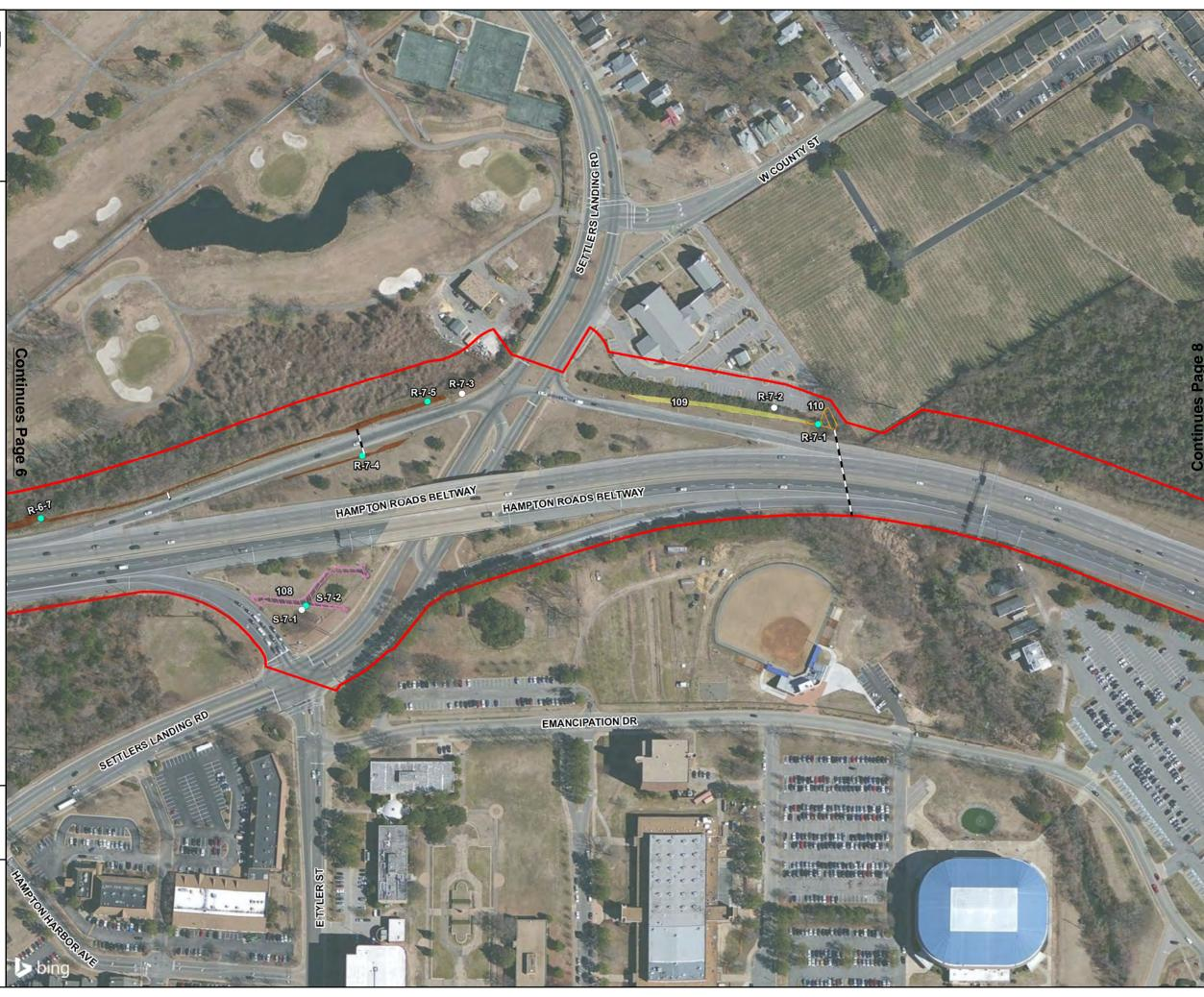
Hampton Roads Crossing Study - Wetland Delineation Maps Map 7 of 20 July 2017

LEGEND









Hampton Roads Crossing Study - Wetland Delineation Maps Map 8 of 20 July 2017

LEGEND

